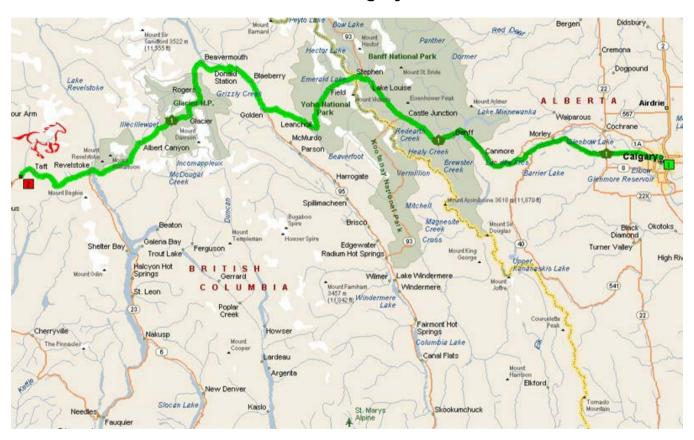


Driving Directions

Mustang Powder guest meet at the Skyline Truck Stop, 44 km west of Revelstoke or 28 km east of Sicamous. This is near Craigallachie, site of the "last spike" in the Canadian Pacific Railroad. Guest vehicles will be left at the Skyline Truck Stop. Meeting time - on the day prior to your first day of skiing. The yellow school bus will be parked conspicuously in the parking lot. Drive directly up to the bus and load all of your gear/luggage into the back of it. Then the bus driver will show you where to park your vehicle. While you are waiting for all of the other guests to arrive you should go to the upstairs lounge at the truck stop, play billiards and have a beverage or coffee. We ask guests to please refrain from excessive drinking prior to your arrival at the ski lodge. If you are going to be late, please call the Skyline directly at 250-836-4949.

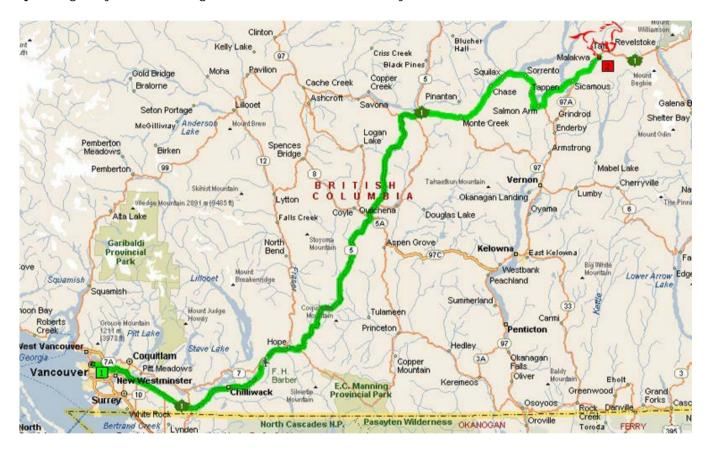
From Calgary



Follow Route 1, the Trans Canada highway west through Banff, Golden and eventually Revelstoke. The Skyline Truck Stop (Esso) is located 44km (27mi) west of Revelstoke. The total distance from Calgary is approximately 450km (275mi) and you should allow 6-7 hours including rest stops. The meeting time is between 3:00 and 3:30 PM Pacific Time and you should set your clock back one hour in Golden. Road conditions can vary depending on the weather and there are often delays along several sections of this route. Roger's Pass is especially susceptible to delays and closures. If significant snowfall is forecast we recommend traveling early to avoid delays. Please visit the 'Road Report' link on our website prior to your departure to get details.

From Vancouver

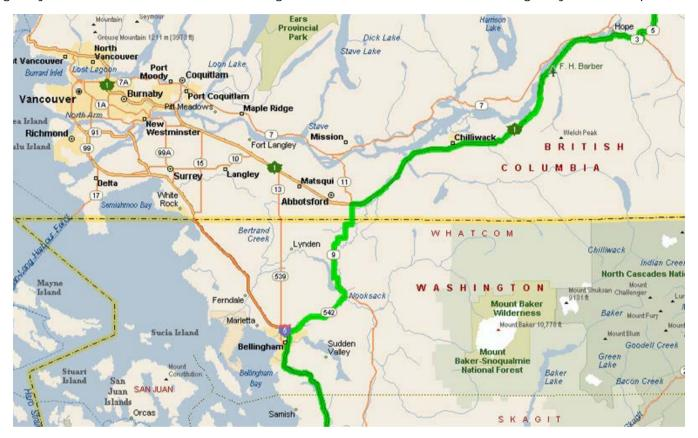
Depart Vancouver on Route 1, the Trans Canada highway east towards Hope. As you approach Hope follow signs for Route 5, the Coquihalla toll highway north to Merritt and then Kamloops. In Kamloops you'll rejoin Highway 1 east through Salmon Arm and eventually Sicamous.



The Skyline Truck Stop (Esso) is located 28km (17mi) east of Sicamous. Meeting time is between 3:00 and 3:30 PM Pacific Time. The total distance Vancouver is approximately 500km (300mi) and you should allow 6-7 hours including rest stops. Road conditions can vary depending on the weather and there are often delays along several sections of this route. Please visit the 'Road Report' link on our website prior to your departure to get details. from

From Seattle

Depart Seattle on the I5 north to Bellingham. Take exit 255 for Route 542, the Mt. Baker highway. Follow signs for Route 9 north to Sumas and the Canadian border. After crossing the border you'll be on Highway 11. Continue north and follow signs for Route 1, the Trans Canada highway east to Hope.



As you approach Hope follow signs for Route 5, the Coquihalla toll highway north to Merritt and then Kamloops. In Kamloops you'll rejoin Highway 1 east through Salmon Arm and eventually Sicamous (see Vancouver directions map). The Skyline Truck Stop (Esso) is located 28km (17mi) east of Sicamous Meeting time is between 3:00 and 3:30 Pacific Time. The total distance from Seattle is approximately 650km (400mi) and you should allow 8-9 hours including rest stops. Remember to bring your driver's license and birth certificate or a valid passport for the border crossing. Road conditions can vary depending on the weather and there are often delays along several sections of this route. Please visit the 'Road Report' link on our website prior to your departure to get details.